

Report No. 48

Implementation of the Agreement on Movement and Access (5-18 September 2007)

The United Nations¹ is submitting the 48^{th} bi-weekly report on the implementation of the 15 November 2005 Agreement on Movement and Access (AMA), covering the period 5 - 18 September 2007.

Overall Progress:

There have been no major changes since the previous reporting period. The Rafah and Karni crossings continue to be closed. Only one single-lane conveyor belt at Karni crossing has been open for the entry of grains and animal feed. Sufa and Kerem Shalom crossings continue to function as the principal alternative entry points for commercial and humanitarian supplies. However, Sufa crossing still has no appropriate infrastructure to handle food supplies and concerns are increasing over the way food products are being processed at the crossing. During the reporting period, 58 truckloads of humanitarian supplies and 735 truckloads of commercial supplies were allowed into Gaza. The total number of imported truckloads (793) has decreased by 33% compared to the previous reporting period (1,183).

Erez crossing was open 11 days out of 14 scheduled days for a limited number of Palestinian senior traders, medical cases and a small number of Palestinians working for international organizations. The crossing has been closed for more than one year and a half (since 12 March 2006) for Palestinian workers.

Changes of note since Report No. 47 (4 September):

- Rafah crossing remained closed and has now been closed for 101 days (last open on 9 June).
- **Karni** crossing remained closed during the reporting period and has been closed for over three months (since 12 June). A single conveyor belt/chute for entering grains and animal feed was open on three days (6, 11 and 17 September) for an average of 6.5 hours, bringing into Gaza the equivalent of 210 truckloads of grains and animal feed compared with 150 truckloads in the previous period.
- **Sufa** crossing was open on all 8 scheduled operating days for the entry of commercial and humanitarian supplies. An equivalent of 425 truckloads entered Gaza through Sufa compared to 794 truckloads during the last reporting period. Sufa crossing remains closed for the entry of construction materials.
- **Kerem Shalom** crossing was open on 5 days during this reporting period for the entry of commercial and humanitarian supplies (compared to 10 days during the previous reporting period). An equivalent of 158 truckloads entered Gaza compared to 239 truckloads during the previous reporting period.
- **Erez** crossing has been closed since 12 June to all Palestinians, except for a limited number of senior Palestinian traders and Palestinian staff from international organizations who were granted special permits to cross to the West Bank and Israel, and some medical cases.
- **Obstacles to movement in the West Bank** increased compared to the previous reporting period (from 532 to 563)². This represents an increase of 48 closures since 9 August and 187 (49.7%) over the baseline figure of August 2005.

No Change since Report No. 47 (4 September):

Convoys between the Gaza Strip and the West Bank:

-	*
Truck convoys	Implementation now 20 months overdue (since mid-January 2006).
Bus convoys	Implementation now 21 months overdue (since mid-December 2005).
Ports:	
Seaport	Awaiting GoI assurance of non-interference with seaport operation.
Airport	Awaiting commencement of discussions since November 2005.

¹ The Office of the Quartet's Special Envoy closed on 28 April. Since then, the United Nations, through the OCHA oPt office, has assumed reporting responsibilities on the implementation of the AMA.

² Since September 14th, OCHA does not count checkpoints on the green line in the overall closure count.

Update: 5-18 September 2007

Rafah 1.a. Operation Days open in period b 0% Actual : Scheduled 0 : 14 Number of days experiencing a closure (total in 2-week period) 14 Working hours (daily ave.)^a Actual : Scheduled 0:12 0% Total working hours in period 0 : 168 Actual : Scheduled 0% 0 С Security incidents on Palestinian side of border

a: The actual working hours per day (ave.) is calculated on the basis of **actual** days open.

b: Rafah opened for 0 days. The crossing was closed this week. (Source EU-BAM).

c: There were no reported security incidents.

1.b. Movement: Travellers and Cargo	In	Out
Travellers through Rafah (daily ave.) ^d	0	0
Number of trucks (daily ave.)	n.a.	n.a.
Number of cars (daily ave.) ^e	0	0

d: The travellers through Rafah (daily ave.) is calculated on the basis of scheduled days open i.e. 14 days.

e: Pending capacity-building of the Palestinian personnel at Rafah.

1.c. Management and Operations	YES/NO
PA established clear operating procedures	YES
Israel provided PA with population registry data	Incomplete
Liaison office established	YES
PA established baggage limits	YES
PA provided the 3rd party the list of names of workers at Rafah	YES
Security working group established	YES
PA customs officials clearing incoming cargo at Kerem Shalom	NO
Kerem Shalom operating procedures being discussed	YES ^f

f: Working level discussions took place prior to 29 March.

Update: 5-18 September 2007

Crossing Points									
Goods - Gaza Strip	Erez		Karni		Kerem Sha	om ^h	Sufa ^h		Total
Days open in period			Primary						
Actual : Schedulea ^a	n.a.	-	0:12	0%	5 : n.a.	-	8:8	-	13
Number of days experiencing a closure	n.a.		12 ^e		n.a.		0		12
Working hours (daily ave.)						•			
Actual : Schedulea ^b	n.a.	-	0.0 : 13.5 e	0%	n.a.	-	n.a. ⁱ	-	0
Utilization ratio ^c	n.a.		no data		n.a.		n.a.		
Total working hours in period						-			
Actual : Scheduled	n.a.	-	0:162	0%	n.a.	-	n.a.	-	0.
Number of trucks out (daily ave.)									
Actual : Scheduled	n.a.	-	0:400 f	0%	n.a.	-	n.a.	-	0.
Agricultural	n.a.		0.0		n.a.		n.a.		0.
Non-Agricultural	n.a.		0.0		n.a.		n.a.		0.
Number of trucks in (daily ave.)	n.a.		0 g		n.a.		n.a.		0
Security incidents on Palestinian side of the crossing ^d	0		0		0		0		0

2.b. F	People - Gaza Strip		Erez			Karni		Kere	em Sha	lom		Sufa		To	tal
	Days open in period		Primary	1											
	Actual : Scheduled	11 :	14 ^j	79%	n.a	a.	-	n.a	a.	-	n.a	а.	-	1	11
	Number of days experiencing a closure	3	3		n.a	a.		n.a	a.		n.a	а.			3
	Working hours (daily ave.)			_									-		
	Actual : Schedulea ^b	n.a. :	16.0 ^k	n.a.	n.a	a.	-	n.a	a.	-	n.a	а.	-	n.:	a.
	Total working hours in period														
	Actual : Scheduled	n.a. :	224	n.a.	n.a	a.	-	n.a	a.	-	n.a	а.	-	n.:	a.
	Travellers through crossing (daily ave.)	Traders	Workers		In	Out		In	Out		In	Out		Traders	Workers
		0	0		n.a.	n.a.		n.a.	n.a.		n.a.	n.a.		0	0

a: Karni crossing is scheduled to operate six days per week (closed Saturdays) while Sufa is scheduled to operate five days per week (closed Fridays and Saturdays). There are no scheduled operating days for Kerem Shalom crossing which is open periodically for humanitarian goods only.

b: The actual working hours per day (ave.) is calculated on the basis of actual days open i.e. 0 days for Karni and 11 days for Erez.

- All other averages are calculated on the basis of scheduled days open.
- c: Ratio of actual vs. planned working hours of scanners and cells.
- d: There were no reported security incidents during the reporting period.
- e: Karni was not open during the reporting period. One single-lane conveyor belt at Karni Crossing was open for about 20 hours for the import of grains and animal feed on 6, 11 and 17 September.
- f: Total truckloads of exported goods was 0 during the reporting period. The daily average number of trucks is calculated on the basis of scheduled days open i.e. 12 (source: PalTrade).
- g: During the reporting period, the total number of truckloads of imports via the open Karni conveyor belt was 210. (In addition, 0 truckloads of aggregates were imported through Karni). The daily average number of trucks is calculated on the basis of scheduled days open i.e. 12 (source: PalTrade).
- h: Kerem Shalom and Sufa may operate as alternative commercial crossing points when Karni is closed. Kerem Shalom is used for humanitarian goods and Sufa for aggregates (construction materials).
- i: According to the Israeli DCL, Sufa crossing is scheduled to open between 08:30 and 15:00 hours.
- j: Erez remains closed for Palestinian workers since 12 March 2006. The crossing is open for limited number of senior traders with valid permits: according to the MoNE, permits are only being granted to senior traders who are at least 35 years old and married with children. Some critical Palestinian humanitarian cases are also permitted to cross subject to prior coordination with IDF.
- k: According to the Israeli DCL, Erez crossing is scheduled to open for Palestinians between 06:00 and 22:00 hours.
- n.a.= not applicable to this report

2

2.c M	lanagement and Operations - Gaza Strip	YES/NO
	New and additional scanner installed at Karni by 31 December 2005	NO
	Common management system adopted by both parties	NO
	New generation of x-ray equipment installed and used	NO
	Passages protected on the Palestinian side of the border	NO
	Training program in place	NO
	Security equipment installed	NO
	PA established a unified system of border management	NO
	Management system developed for Karni applied to Erez and Kerem Shalom	NO

2.4Management and Operations - West Bank	Tarkumiya	Jalame	Sha'ar Ephraim
Israel put in place similar arrangements to make West Bank passages fully operational	NO	NO	NO
Operational procedures developed for those passages	NO	NO	NO

Update: 5-18 September 2007

Gaza Strip Seaport	
	YES/NO
Gol assured donors that it will not interfere with operation of seaport / letter sent	NO
Tripartite committee to develop security and other arrangements for the port established	NO

Gaza Strip Airport

Discussions continuing on security, construction and operations issues

		YES/NC
Bus convoys established by December 15 2005		NO
Truck convoys established by January 15 2006		NO
Detailed implementation arrangements worked out		NO
Buses (both directions - ave. in period)		•
Number of convoys per day	0	
Number of people per day	0	
Trucks (both directions - ave. in period)		
Number of convoys per day	0	
Number of trucks per day	0	

Movem	ent Within the West Bank			
Obstacle	reduction			YES/NO
	Work ongoing to establish a plan to reduce obstacles			NO
	Plan to reduce obstacles completed by 31 December 2005			NO
				•
		Current count	Baseline (1 Aug 05) ^b	% increase over baseline
	Number of identified obstacles ^a	563	376	49.7%
	of which manned	88	59	49.2%
	of which unmanned	475	317	49.8%

a: OCHA compiles several times a year a comprehensive count of physical obstacles to Palestinian movement in the West Bank. These figures reflect a comprehensive update run between the 9th August and the 15th September. Since 15th Speptember, OCHA does not count checkpoints on the Green Line in the total closure number.

b: This first figure was agreed upon by OCHA and the IDF in August 2005 and is used as the baseline for the AMA.

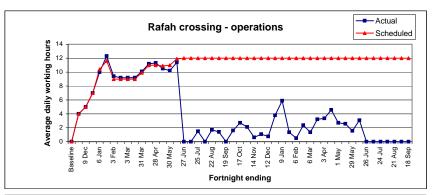
YES/NO

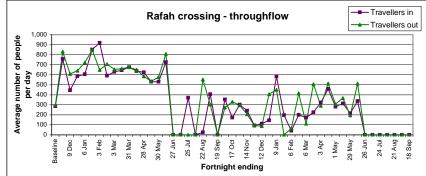
NO

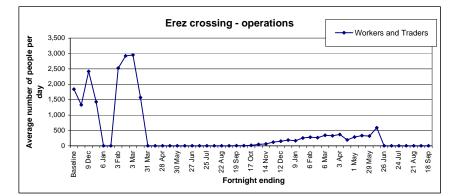
Trend Analysis - Traveller crossing points

Rafah	·	Baseline Jan 04 - Jun 05	Period 47 22 Aug - 4 Sep 07	Period 48 5-18 Sep 07
Working hours per day (ave.)		501104 - 501105	22 Aug 4 00p 07	3-10 Sep 07
Ad	ctual	no data	0.0	0.0
Sched	uled	no data	12	12
Days open in period				
Ad	ctual	n.a.	0	0
Sched	uled	n.a.	14	14
Number of days experiencing a closure (total in period)		2.8 (ave.)	14	14
Travellers through Rafah in (daily ave.)		286	0	0
Travellers through Rafah out (daily ave.)		297	0	0
No. of trucks out (daily ave.)		0	n.a.	n.a.
No. of cars in (daily ave.) ^a		0	0	0
No. of cars out (daily ave.) ^a		0	0	0
Security incidents on Palestinian side of border		no data	0	0

a: Pending capacity-building of the Palestinian personnel at Rafah.







Erez	Baseline	Period 47	Period 48
	Jan 04 - Jun 05	22 Aug - 4 Sep 07	5-18 Sep 07
Working hours per day (ave.)			
Actual	no data	n.a.	n.a.
Scheduled	no data	16.0	16.0
Days open in period			
Actual	n.a.	14	11
Scheduled	n.a.	14	14
Number of days experiencing a closure (total in period)	7.6 (ave.)	0	3
Workers & traders in (daily ave.)	no data	no data	no data
Workers & traders out (daily ave.)	1,841	0	0
Security incidents on the Palestinian side of the crossing	no data	0	0

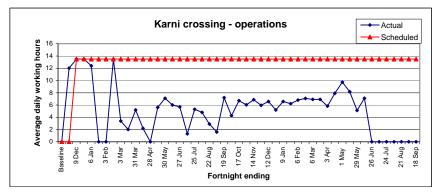
Trend Analysis - Goods traffic crossing points

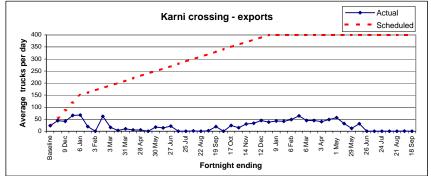
Karni	Baseline	Period 47	Period 48
	Jan 04 - Jun 05	22 Aug - 4 Sep 07	5-18 Sep 07
Working hours per day (ave.)			
Actual	no data	0.0	0.0
Scheduled	no data	13.5	13.5
Utilization ratic ^b	no data	no data	no data
Days open in period			
Actual	n.a.	0	0
Scheduled ^c	n.a.	12	12
Number of days experiencing a closure (total in period)	2.2 (ave.)	12	12
Number of trucks out (daily ave.)	23	0.6	0.0
Agricultural	no data	0.6	0.0
Non-Agricultural	no data	0.0	0.0
Number of trucks scheduled out (daily ave.)	no data	400	400
Number of trucks in (daily ave.) ^d	205	0	0
Security incidents on Palestinian side of the crossing	no data	0	0

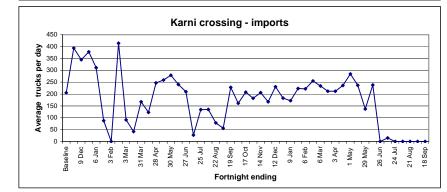
b: Ratio of actual vs. planned working hours of scanners and cells.

c: Karni is closed on Saturdays.

d: This figure does not include aggregates. Source: PalTrade.



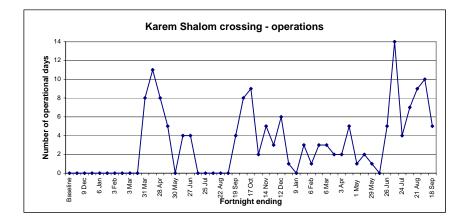




Erez		Baseline	Period 47	Period 48
		Jan 04 - Jun 05	22 Aug - 4 Sep 07	5-18 Sep 07
Working hours per day (ave.)				
	Actual	n.a.	n.a.	n.a.
Sch	eduled	n.a.	n.a.	n.a.
Days open in period				
	Actual	n.a.	n.a.	n.a.
Sch	eduled	n.a.	n.a.	n.a.
Number of trucks out (daily ave.)		n.a.	n.a.	n.a.
Agric	ultural	n.a.	n.a.	n.a.
Non-Agric	ultural	n.a.	n.a.	n.a.
Number of trucks scheduled out (daily ave.)		n.a.	n.a.	n.a.
Number of trucks in (daily ave.)		n.a.	n.a.	n.a.

Trend Analysis - Goods traffic crossing points (continued)

Kerem Shalom	Baseline	Period 47	Period 48
	Jan 04 - Jun 05	22 Aug - 4 Sep 07	5-18 Sep 07
Working hours per day (ave.)			
Actual	n.a.	n.a.	n.a.
Scheduled	n.a.	n.a.	n.a.
Days open in period			
Actual	n.a.	10	5
Scheduled	n.a.	n.a.	n.a.
Number of days experiencing a closure (total in 2 week period)	n.a.	n.a.	n.a.
Number of trucks out (daily ave.)			
Agricultural	n.a.	n.a.	n.a.
Non-Agricultural	n.a.	n.a.	n.a.
Number of trucks scheduled out (daily ave.)	n.a.	n.a.	n.a.
Number of trucks in (daily ave.)	n.a.	no data	no data
Security incidents on Palestinian side of the crossing	n.a.	0	0

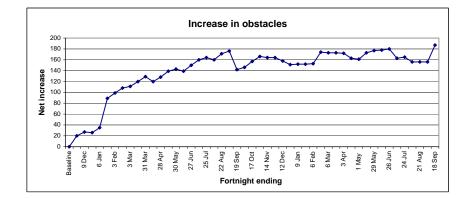


Trend Analysis - other

Convoys	Baseline	Period 47	Period 48	
	Jan 04 - Jun 05	22 Aug - 4 Sep 07	5-18 Sep 07	
Buses (both directions)				
	No. of convoys per day	0	0	0
	No. of people per day	0	0	0
Trucks (both directions)				
	No. of convoys per day	0	0	0
	No. of trucks per day	0	0	0

Movement within the West Bank	First figure ^e 1 Aug 05	Period 47 22 Aug - 4 Sep 07	Period 48 5-18 Sep 07
No. of identified obstacles	376	532	563
of which manned	59	86	88
of which unmanned	317	446	475

e: This first figure was agreed upon by OCHA and the IDF and is used as the baseline.



Technical notes to the Report on the Implementation of the Agreement on Movement and Access

The AMA is primarily concerned with the movement of Palestinians and commercial goods traffic into and out of the Gaza Strip. However, movement of humanitarian workers and goods across some of the checkpoints is also included in some of the figures. To clarify the reporting figures, an explanation of the AMA report for each crossing follows:

- Rafah. Rafah crossing was opened by 25 November 2005, as scheduled in the AMA. It is monitored by the EU Border Assistance Mission (EU BAM). There are two aspects of movement through Rafah monitored by the AMA report:
 - a. *Movement of people* into and out of Egypt. The AMA report details only Palestinian ID card holder movement. The AMA reports the crossing open only when it is open for Palestinian ID card holders. Others may cross with prior agreement.
 - b. Commercial goods traffic export to Egypt. To date there has been no movement of commercial goods through Rafah.

The EU-BAM monitors are based in Israel and travel to Rafah via Kerem Shalom when both Rafah and Kerem Shalom are open.

2. Karni.

- a. *Commercial goods traffic.* Karni is the primary crossing point for commercial goods into and out of the Gaza Strip. The crossing point is reported 'open' if it is open for imports *and/or* exports. The AMA states that the target for the number of trucks passing through Karni out of the Gaza Strip was 150 by the end of 2005, rising to a target of 400 by the end of 2006. Thus, the scheduled figure in the table on page 3 is set at 150 (the agreed minimum) but the graphical representation of the target in the trend analysis (page 6) shows a dotted line rising to 400 from December 2006.
- b. *Movement of people* to and from Israel/the West Bank. Karni is a back up for personnel movement (for use when Erez is closed). Thus, there are no scheduled working days for personnel movement.
- c. *Humanitarian goods.* Karni is also a crossing point for humanitarian goods into the Gaza Strip. The truckloads of 'goods in' reported on page 2 include both commercial and humanitarian goods. Current data sources do not distinguish between humanitarian and commercial goods.

3. Erez.

- a. *Movement of people* (workers and traders) to and from Israel/the West Bank. Erez is the primary crossing point for people into and out of the Gaza Strip. .
- b. *Commercial goods traffic* to and from Israel/the West Bank. Erez is a back up for commercial goods movement (for use when Karni is closed). Thus there are no scheduled working days for goods.
- c. *Humanitarian movement.* International humanitarian staff may cross with prior agreement but are not included in the AMA report.

4. Sufa.

a. *Commercial goods*, specifically aggregates for construction, although other commercial goods may be imported to the Gaza Strip through Sufa periodically. Sufa is reported as 'open' whenever it is open for aggregates, other commercial goods or humanitarian goods. There are no scheduled opening days or hours specified in the AMA.

5. Kerem Shalom.

- a. Humanitarian goods. Kerem Shalom is an alternative entry point for humanitarian goods.
- b. Commercial goods traffic to and from Israel/the West Bank. The Palestinian Authority has refused to accept Kerem Shalom as an alternative commercial crossing point as it is located in Israel. Kerem Shalom is reported as 'open' whenever it is open for humanitarian goods. There are no scheduled opening days or hours specified in the AMA.

6. General

The '**number of days experiencing a closure'** is actually the number of days that a checkpoint is completely closed when it was scheduled to be open, for reasons other than a mutually agreed holiday. The agreement does not define a 'closure'. Where a checkpoint is closed for only a few hours during the day (or opens late/closes early) it is recorded as 'open'.